TECHNOLOGIES

Large Scale Simulation Current Approaches and Future Challenges Jim Kogler 4/25/2022



Scalability Requires System-wide Design



Simulate

A Simulation Engine that can efficiently **simulate** millions of entities all over the planet

Scalable "Power Plant"



Communicate

A Data Storage and Transmission Infrastructure that can **communicate** data about millions of entities

Scalable "Power Grid"



Visualize

Virtual Simulators that can connect to million-entity simulations, and efficiently **visualize** thousands of entities that are most relevant to the player

Smart and Efficient "Appliances"

2



© 2021 MAK Technologies - MAK Confidential and

ST Engineering

What is the Goal of Scalability?



Crowd Modeling

Football stadiums, concerts, threats to large civilian groups need to be modeled. How many people attend the Olympics? How many attend a US Presidential Inauguration?



Mega City

Large city modeling? The vehicles, people, and patterns of life of mega cities. What terrorism threats to people face in these cities?



The World

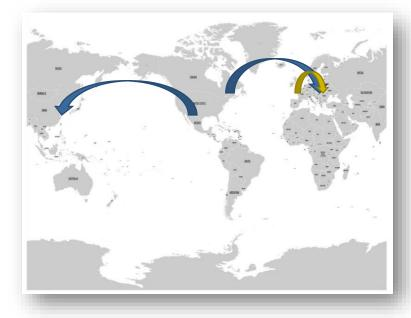
Shipping, smuggling, sanction busting ships. To protect our borders we need to think about things that can be very far away.

3



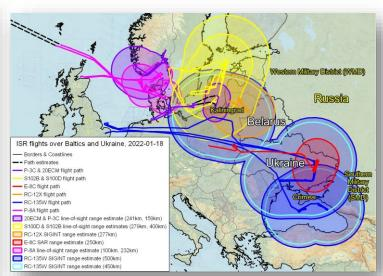
ST Engineering North America

What is a Large-Scale Simulation?



World-Wide Logistics

NATO Partners face threats around the world. Modeling logistic supply chains in *contested* areas requires tools that span the planet and can model modern threats.



Large Area Exercises

Air and Maritime exercises cover large areas and involve diverse assets. Training for tomorrow's wars will not be done in a village in the Middle East.



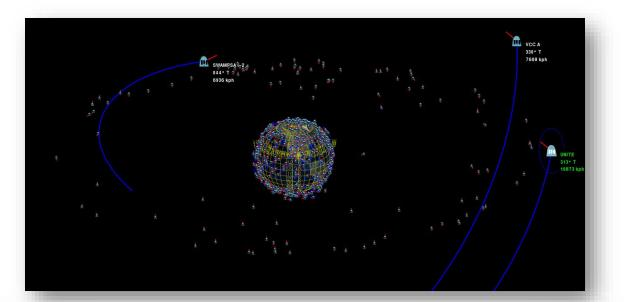
Command Staff Training

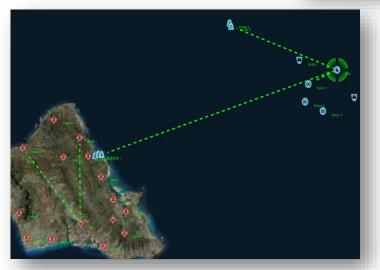
NATOs current threats are large. Serious training will require serious simulation capabilities



ST Engineering North America

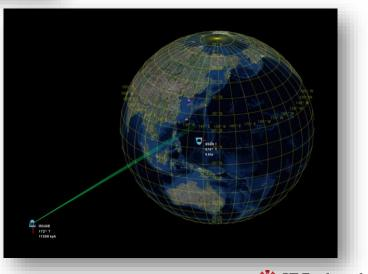
What is a Large-Scale Simulation?





Space

Modern combat will include space modeling, for communications, early warning systems, and advanced weapons.



5



© 2021 MAK Technologies - MAK Confidential and

Synthetic Environment and the Architecture

The **Synthetic Environment** is a digital twin of planet Earth. It's the physical space where entities interact to address the purpose of our simulations.

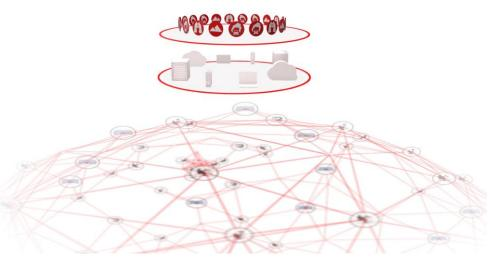
The **Architecture** that enables a Synthetic Environment has three layers

The **Simulation Software Infrastructure** that runs the simulations that model: the platforms, weapons, weather, atmosphere, terrain, oceans, etc.

The **Compute Deployment Layer** that hosts the Simulation Infrastructure. This is the computers and graphics cards and storage that implements the system.

The **Network Infrastructure** that shares the state and interactions of all the simulation objects across the machines in the middle layer. Sometimes this gets lumped in with the Physical Layer









Network Infrastructure

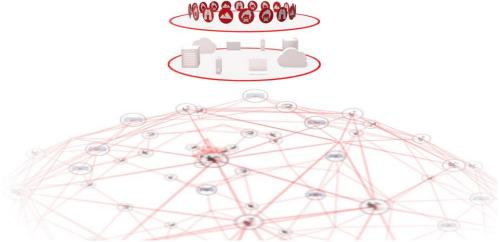
Most of the focus so far has been on Network Infrastructure:

There are many proven examples of network interoperability architectures that can achieve scale. E.g. HLA, Legion (3.8million), Improbable, ...

Combining data using a Cache Coherent Data Oriented Design means you can send a LOT more information between federates.

3 Million entities have been achieved; many more are possible.





ST Engineering




The Journey Legion

Legion focuses on Communication:


- Sending fewer data packets with large blocks of information allows for higher throughput than sending many smaller packets with less data
- Having a central server with accurate data allows for no late joiner penalty
- Keeping the data in a decoded contiguous block allows for faster processing and updating of the data





ST Engineering



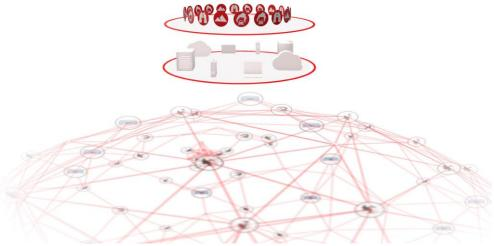


Network Infrastructure

Key takeaways:

- Focus on the ability to standardize
- Remember existing standards HLA still solves 99% of the problems.
 - Most performance limitations simulators face these days are all related to the SIM, not the network.
- Make sure you don't get locked into an environment that requires specific physical infrastructure or a specific Orchestration Layer.





10



- ST Engineering North America

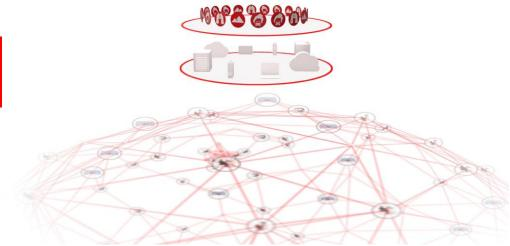
Orchestration Layer

There are many proven deployment architectures that can achieve scale. E.g. computers in peer-to-peer networks, virtualized servers, clouds, etc.

Key Takeaways:

- Prefer commercial solutions
- Make sure this layer remains optional
- Don't get overly tied up with the Network/Physical Layer
- Don't be tricked into believing that the orchestration layer can overcome shortcomings in the SIM and offer much of anything for scale





11



ST Engineering North America

Simulation Software Infrastructure

The Simulation Software Infrastructure that runs the simulations that model: the platforms, weapons, weather, atmosphere, terrain, oceans, etc.

The compute deployment layer that hosts the Simulation Infrastructure. This is the computers and graphics cards and storage that implements the system.

The network Infrastructure that shares the state and interactions of all the simulation objects across the machines in the middle layer.





ST Engineering
North America



Simulation Software Infrastructure

With the second se

#5



Orchestration Layer

Network Infrastructure

14

ST Engineering North America

The Simulation Software Infrastructure that runs the simulations that model: the platforms, weapons, weather, atmosphere, terrain, oceans, etc.

The compute deployment layer that hosts the Simulation Infrastructure. This is the computers and graphics cards and storage that implements the system.

The network Infrastructure that shares the state and interactions of all the simulation objects across the machines in the middle layer.

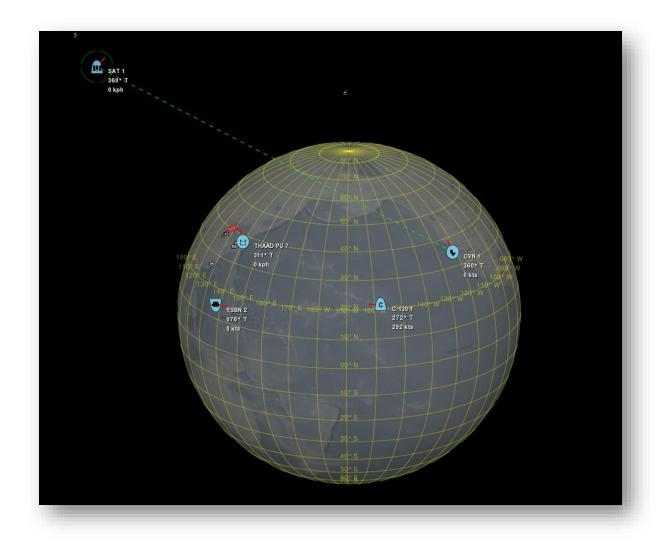


Planetary Digital Twin Round Earth Everywhere

A Round Earth

- Always assume a round earth, no cheating
- All calculations need to be done in 64 bits
- This is often contrary to what Game Engines
 need

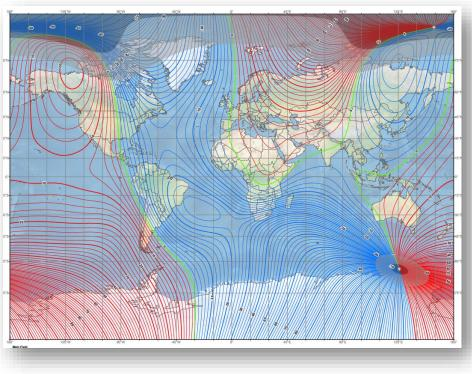








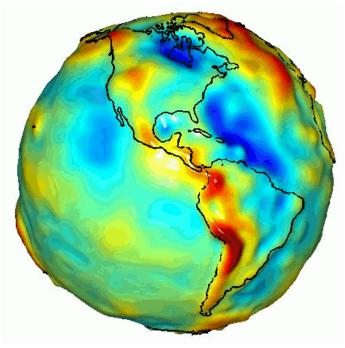
Planetary Digital Twin Magnetic Model and EGC 84



Wikicommons

Earth Magnetic Model

- Flight planning and tasking in large areas require a whole Earth Magnetic model
- This has to be fully integrated into tasking and planning



NASA/JPL/UT Center for space research

16

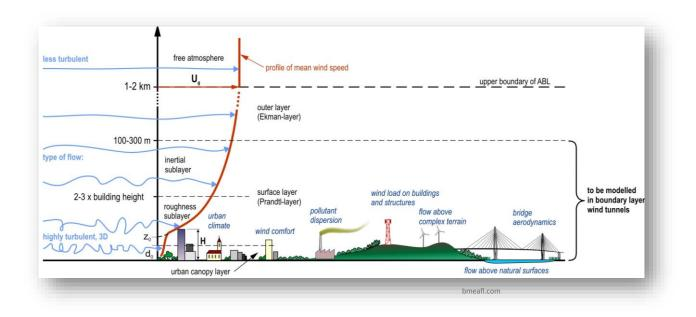
Earth Gravitation Model

- The Earth isn't round, and the ocean isn't flat
- Correct modeling of the EGC is needed for large area maritime environments, especially as we deal with LVC environments



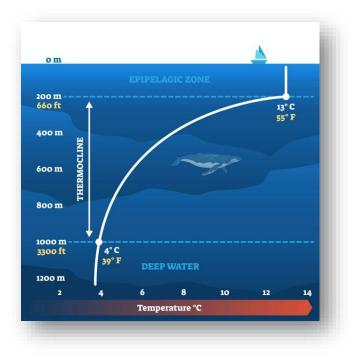
ST Engineering

Planetary Digital Twin Complex Weather Environments



The Complex Atmosphere

The atmosphere varies significantly from the ground to space. Modeling wind speeds and pressure changes greatly impact aircraft speeds and fuel consumption.



The Complex Ocean

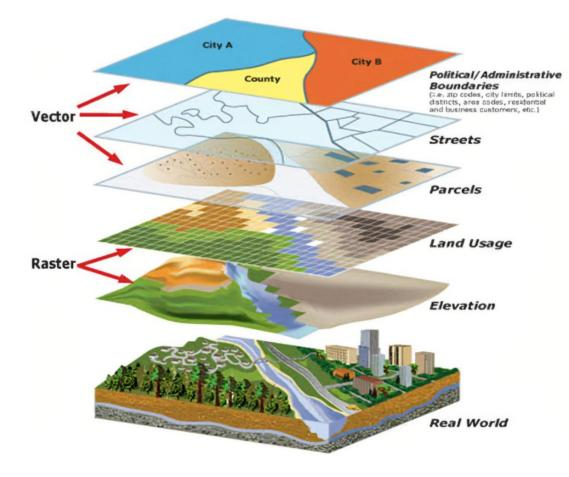
The Ocean is as complex as the atmosphere, changes to salinity and pressure effect sensors and movement under the sea



17

ST Engineering

Planetary Digital Twin Open GIS Standards



The Data You Need

- Build terrains using common GIS tools. The less M&S specific processing the better.
- Support Legacy terrain formats, but don't buy into an M&S mind set here.



ST Engineering

North America

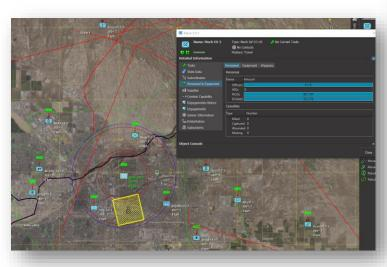
Simulating all that Data







Common Simulation Infrastructure Aggregate and Entity Level Simulation



Aggregate Level Modeling Simulates at the unit level, allowing for very large entity count simulation without the details of individual objects

MAK TECHNOLOGIES



Entity Level Modeling Simulates every object, allowing for ideal 3d placement and visualization via ISR

Proprietary

Common Simulation Infrastructure

- Allows for common terrains •
- Consistent UX •
- Integrated scenario configuration •
- Efficient Plugin development •

Unsolved Problems

- Still no good object Model adopted by the community. Some FOMs for WARSIM, but no open standards.
- There is talk about even dropping the Aggregate PDUs in DIS.
- Need general strategies for mixing the two concepts.



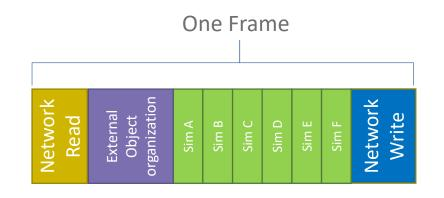


The Frame

- Every non-deterministic simulator works with frames.
- You can only do so many things each frame.
- The longer the frame, the less time things have to react, the less time things have to behave in a reasonable way.

Components of a Frame

- Read in from the network
- Do some spatial organization to allow for fast look up of things.
- Write the data out to the network.



ST Engineering

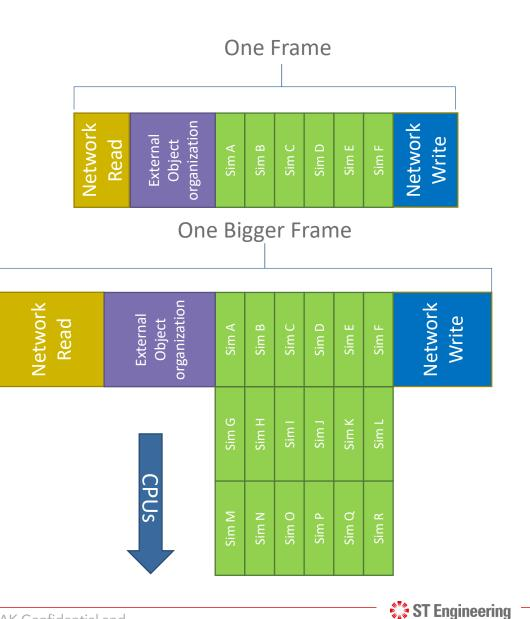


Multi-Threading

 Multi-Threading allows you to add more entities, but usually at the cost of increasing the header and footers

Legacy Systems and Amdahl's Law

- The biggest bottleneck in most simulations isn't the network read/write. It's the actual simulation of the entity.
- HLA networks will not get bogged down until you have added a lot more entities.
- Even as HLA networks get bogged down, most of the bogging often happens around late joiners, and how the FOM data is structured









- The network read problem is structural in HLA, things have to be encoded/decoded for the network, and data is (when using good FOM design) not tightly packed.
- Legion alleviates this, at least pushes it down the road a lot farther.

External Objects

Data Segmentation is the standard answer, but it's a highly incomplete one.


Network Read External Object obj A Obj S Obj C

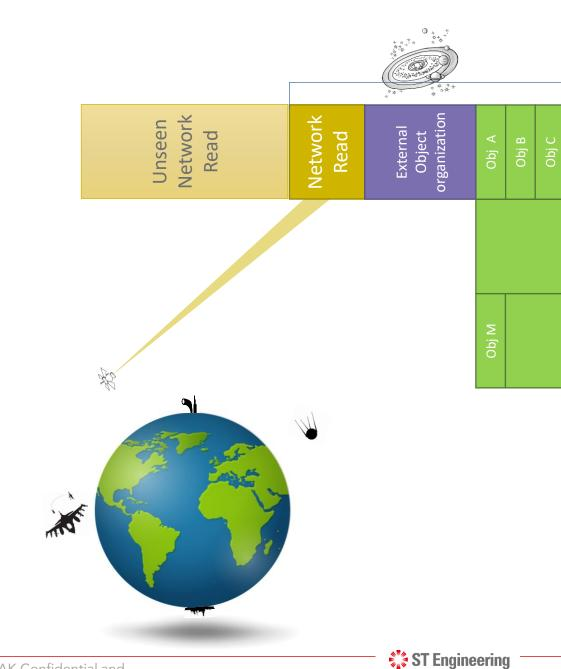
Obj M





Understanding all the Data





North America



© 2021 MAK Technologies - MAK Confidential and

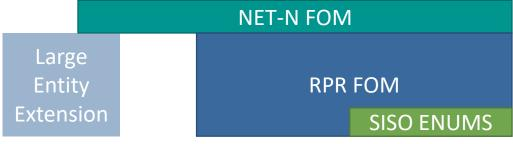
An Object Model for Scalability

Breaking up Large (Millions) of entities into areas or force type (Air/Ground/Civilian etc.) helps with high quality visualization systems.

It doesn't work for IOSs which often need to see and understand the whole scenario. Tasks require addressable objects for planning and interaction. If you cannot see it, and cannot know about it, then you cannot task it or work it into your plans.

For realistic tasking, the entire object list needs to be known and "searchable." This can be solved with low fidelity object lists with generalized locations and low update rates.

oggle Pinned Label					
āsk	Þ	Embarkation	►		
Set		Engagement	►	Fire at Target	
Plan		Movement	►	¢ The de larget	
⁄lanage Plan	►	Radio	►		
Manage Reactive Tasks		Wait	►		
nformation I					





City Scalability

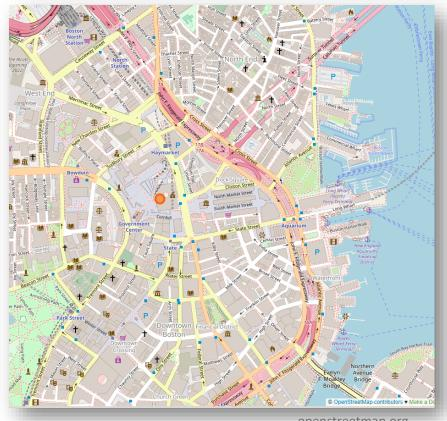
How do you define a city simulation?

Emergent Behaviors

- Define needs and wants: Need religion, get angry at soldiers, need food, need schooling etc.
- Behaviors emerge, but do you get what you want? Does it help • with training? What is your goal?

Predefined

- Define flows and expected behaviors: Rush hour at X time, prayers at Y time, children to school at various times.
- Behaviors are predetermined and defined, helps with training but is it real?



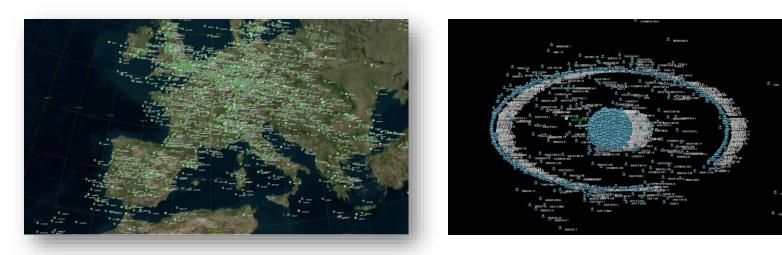
openstreetmap.org

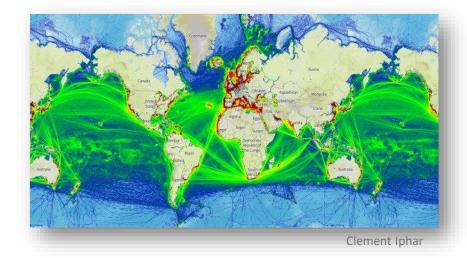
North America



🗱 ST Engineering

Simulating Real Entities





Populate the simulated world with real world data (either historical or live)

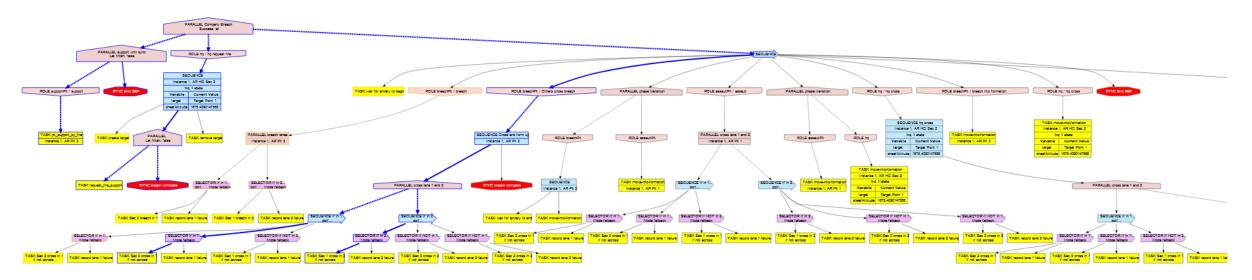
- Air Traffic from ADS-B streams
- Shipping traffic from AIS transponder data
- Satellite data from TLEs



ST Engineering

North America

Complex Coordinated Behaviors



Large scenarios require complicated coordinated behaviors that are:

- Bi-directional communication chains -> information needs to pass up, and orders need to flow down
- Simulations need to understand entity roles and relationships

And don't forget:

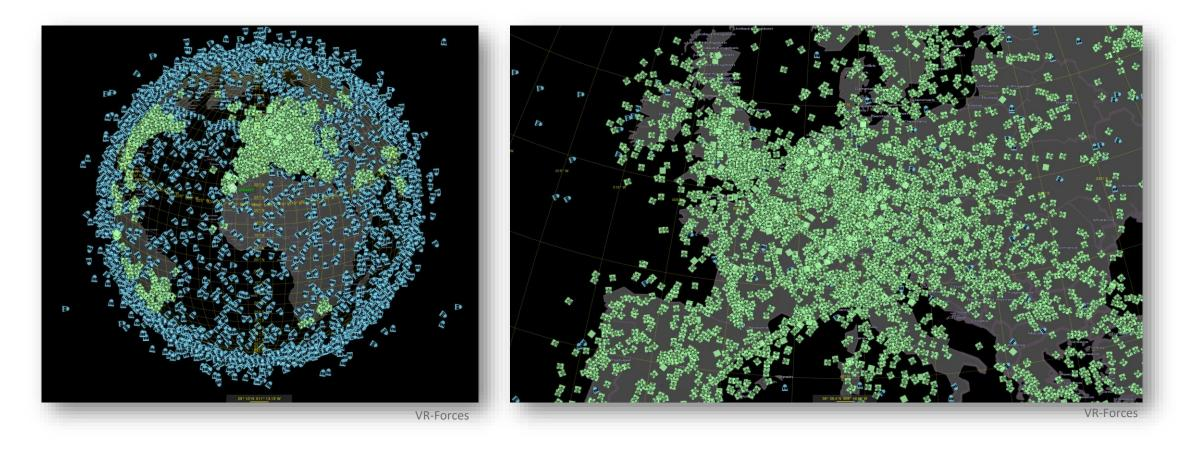
- Any complex behavior needs detailed terrain access and coordination (of course weather too)
- A framework for easy modification to support different doctrines



👫 ST Engineering

North America

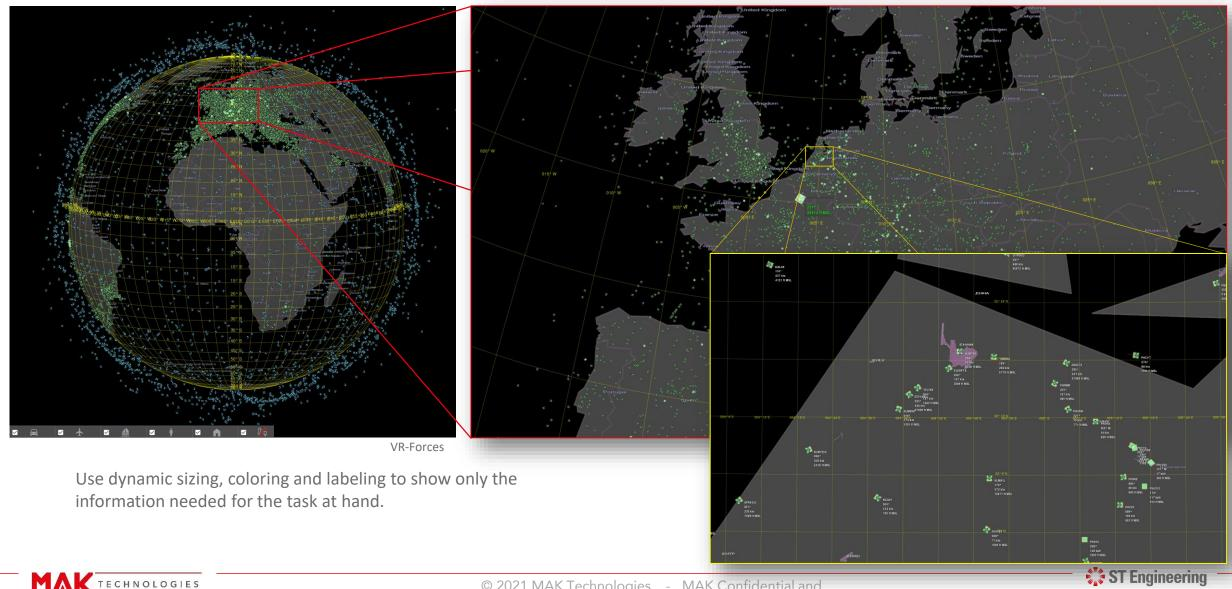
Screen Decluttering







Screen Decluttering





© 2021 MAK Technologies - MAK Confidential and Proprietary

TECHNOLOGIES

